Travis County Park Needs

April 7, 2011

August 15, 1938

To the Commissioners Court of Travis County, Austin, Texas.

As soon as you can have survey and field notes made, I will execute legal deed for approximately five acres of my land fronting on the waters legal deed for approximately five acres or my land fronting on the mate of Marshall Ford Lake, in Travis County, Texas, to be used as a public or marshall ford take, in Travis County, Texas, to be used as a public park only, owned and controlled by Travis County, Texas, the only reservation to be included in said deed will be that on said area no enservation to be included in said deed will be that on said are terprise of profit of any kind whatsoever shall be permitted.

The execution of the above deed shall be in consideration of Travis The execution of the above deed shall be in consideration of Travis
County, Texas, constructing a road and measurement bridges from the Marshall
Ford Dan Road to and across said property to be deeded for public part
purposes, said road to be constructed over my land on might of may to be
denated to the county, and to be built so as to provide a safe and usable
road for the benefit of the general public.

This B. Hughes.

WHEREAS, the Tourism and Recreation Department of the Austin Chamber of Commerce has worked consistently throughout the years for the establishment of adequate and useful recreational facilities in this area; and

WHEREAS, the tourist industry is now one of the largest industries. in Texas; and

WHEREAS, the Board of Directors of the Austin Chamber of Commerce, at the beginning of the 1963 calendar year, expressed support for the proposed Travis County Park on LCRA property at Lake Travis; and

WHEREAS, the County Judge and Commissioners of Travis County have now approved the establishment of such a park, and are entering into a cooperative agreement with the Lower Colorado River Authority for the operation of this park;

NOW THEREFORE BE IT RESOLVED that the Board of Directors of the Austin Chamber of Commerce does hereby commend and publicly express their appreciation to the Honorable J. H. Watson, County Judge, Travis County, and County Commissioners Arthur A. Swenson, Robert E. Barker, N. L. Gault, and A. L. Boothe of Travis County for their foresight in making this public park a reality and for their wisdom for providing the recreational needs of the citizens of Travis County;

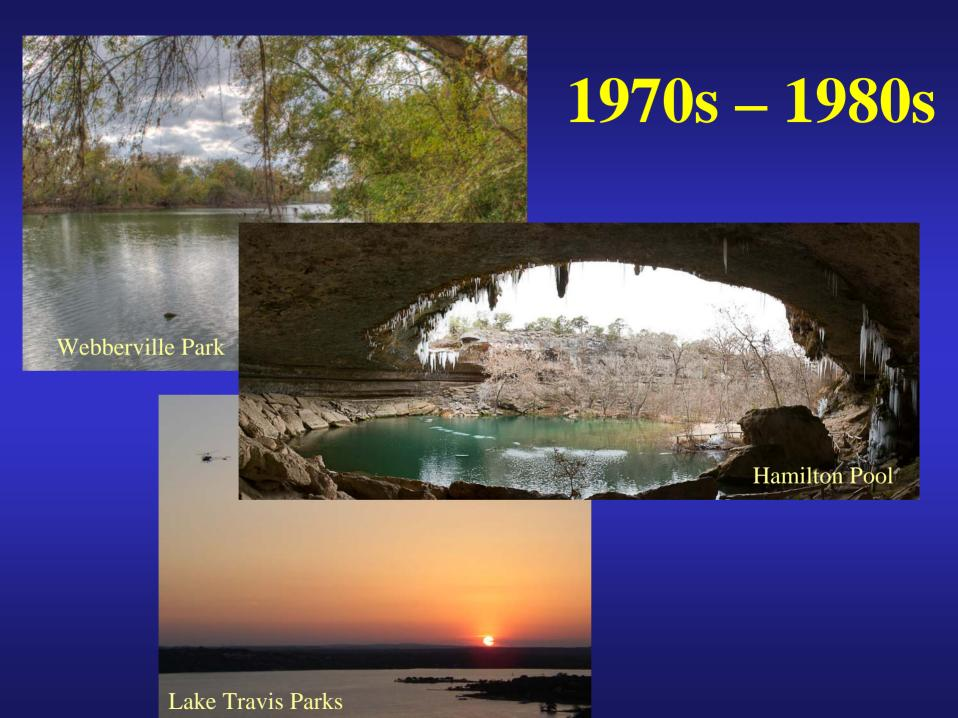
BE IT FURTHER RESOLVED that this resolution be recorded in the official minutes of this Board and that a copy of this resolution be presented to the County Judge and County Commissioners.

Passed unanimously by the Board of Directors of the Austin Chamber of Commerce August 6, 1963.

oe K. Wells, President

Vic Mathias, Manager

V 7 Pg 69



System-wide Planning...

Parks 2000 – adopted 1997

Parks and Natural Areas Master
 Plan – adopted 2006

Parks 2000 Priorities

- Improve Lake Travis parks
- Provide athletic facilities in eastern Travis County

Lake Travis Park Needs...

zone uses

· infrastructure improvements

basic amenities

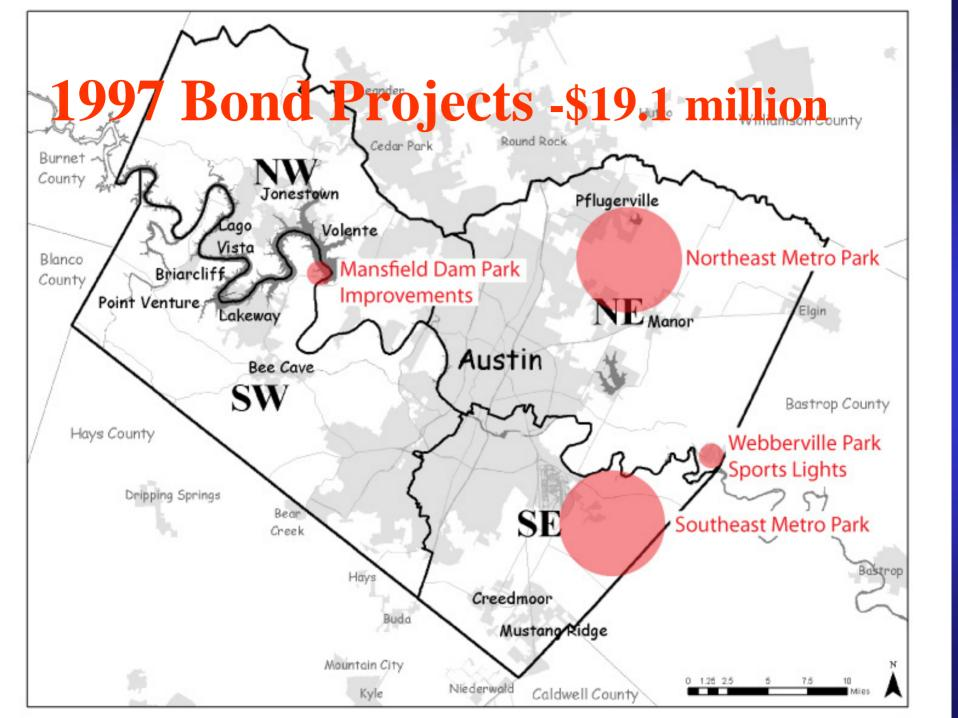
habitat restoration

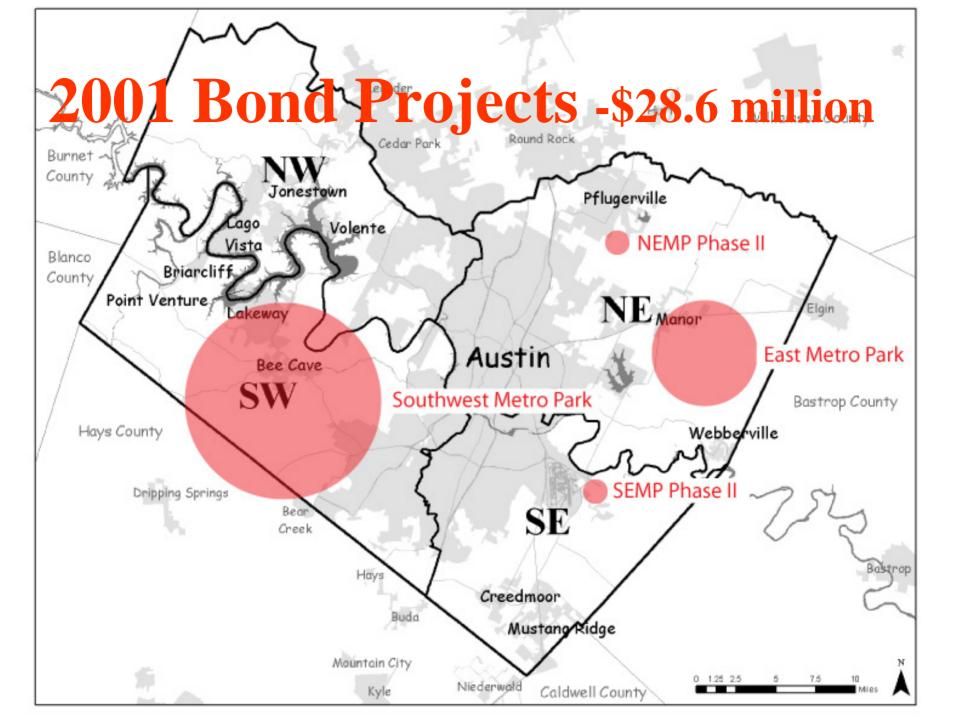
Metro Park Needs...

land

athletic facilities

natural areas





Parks and Natural Areas Master Plan Priorities

- Provide hiking, biking, and walking trails
- Provide natural resource-related opportunities
- Protect, restore natural and cultural resources...especially water

USCOE Recreation Study

| Walking (General) | 81% |
|-------------------------|-----|
| Swimming Outdoor Pool | 67% |
| Swimming Natural Waters | 54% |
| Picnicking | 52% |
| Jogging (General) | 49% |
| Using Playgrounds | 48% |
| Bicycling (General) | 44% |
| Boating (General) | 33% |
| Camping in Tent | 30% |
| Fishing | 27% |

Participation Constraints

| | Percent (Interested in Activity) Citing Reason for Not Participating | | | | | | | | |
|--|--|-----------------------|-----------------------|--------------------------|------------------------------|---------------------------------|-----------------------|-------------------------------|-------------------------------|
| | Time Constraints | | | Facility Constraints | | | | Equipment Constraints | |
| Outdoor Activity | Work Obligations | Family Obligations | School Obligations | No Place 10 go Nearly | Don't Krow Where to Go | Safety or Health Concerns | Fees too Expensive | Equipment Too Expensive | Don't Own Boat or Horse |
| Walking (General) | | | | | | | | | |
| Swimming In Outdoor Pools | 23 | 10 | 7 | 17 | 3 | 14 | 3 | | |
| Walking On Roads/Sidewalks | 31 | | 5 | 12 | | 13 | | | |
| Cultural/Arts Activities | 33 | 22 | 17 | 16 | 12 | | | <u></u> | |
| Swimming In Natural Waters | 22 | 6 | 8 | 22 | 16 | _ 4× | U /0 | | |
| Picnicking | 45 | 19 | 16 | 12 | 5 | | / • | | |
| Running, Jogging (General) | | | | | | | | | |
| Using Playgrounds | 10 | 13 | 6 | 6 | | | | | |
| Bicycling (General) | 18 | 8 | | 9 | 4 | | | 10 | |
| Visiting Nature/Outdoor Education Ctrs | 27 | 18 | 8 | 14 | 8 | 2 | 0^{2} | | |
| Walking On Unpaved Trails | 22 | 7 | 2 | 26 | 11 | D | //0 | | |
| Run, Jog On Roads/Sidewalks | 22 | 2 | 2 | 9 | | 11 | | 2 | |
| Using Water Parks | 24 | 9 | 3 | 26 | 10 | | | | |
| Walking On Paved Trails | 21 | 6 | 2 | 23 | 13 | 36 | 0/0 | | |
| Residential Wildlife Watching | 22 | 15 | 13 | | | | | | |
| Boating (General) | | | | | | | | | |
| Camping In Tent | 48 | 13 | 12 | 7 | 10 | 3 | | 13 | |
| Bicycling On Roads | 26 | 13 | 10 | 9 | 6 | 9 | | 15 | |
| Fishing | 29 | 13 | 21 | 9 | 3 | 26 | 0/ | 6 | |
| Run, Jog On Unpaved Trails | 17 | 4 | 4 | 31 | 8 | 6 | //0 | | |
| Run, Jog On Paved Trails | 14 | 7 | 4 | 14 | 17 | 11 | | | |
| Basketball | 27 | 18 | 16 | 12 | 4 | | | 2 | |
| Miniature Golf | 31 | 18 | 12 | 8 | 8 | | | | |
| Using Community Gardens | 35 | 22 | 13 | 11 | 16 | | | | |
| Golf | 28 | 12 | 8 | 4 | | 2 | 6 | 10 | |
| Wildlife Viewing Trips | 37 | 19 | 13 | 13 | 16 | | | | |
| Bicycling On Paved Trails | 26 | 6 | 6 | 20 | 16 | _3(| % 0 | 9 | |
| Soccer | 33 | 21 | 6 | 14 | 8 | | | 4 | |
| Tennis | 33 | 28 | 15 | 7 | 7 | | | 12 | |
| Volleyball | 34 | 26 | 14 | 6 | 10 | | | | |

The Language of Conservation


(The Nature Conservancy/Trust for Public Lands, 2004)

Water!


Working farms and ranches

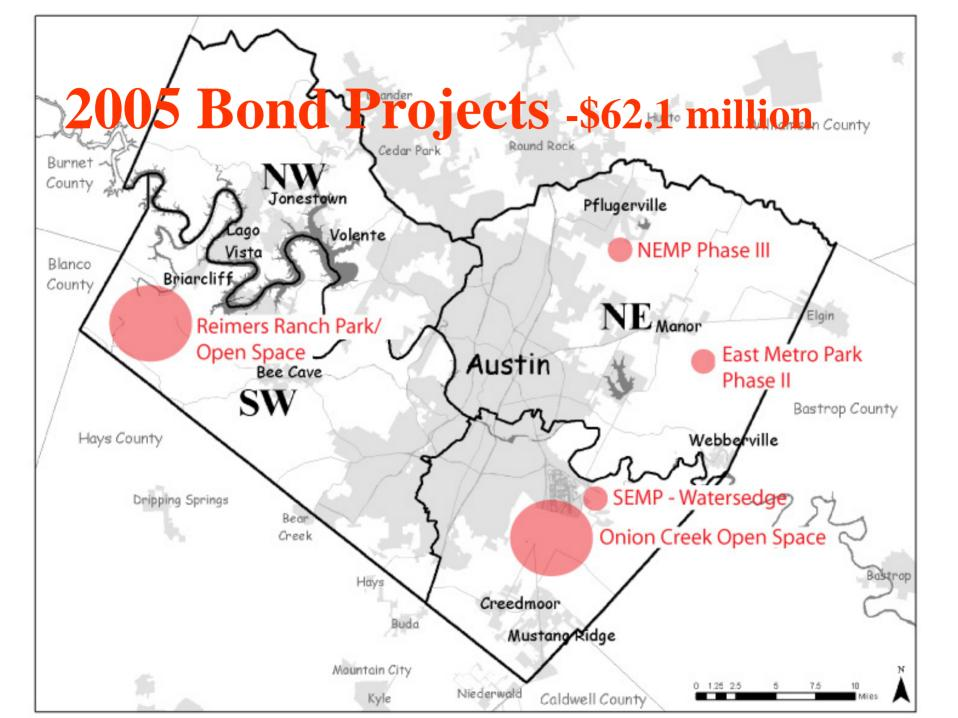
Wildlife











Travis County Greenprint

Travis County, TX Greenprint Overall Conservation Priorities

This map shows the Travis County, TX Greenprint and the overall conservation priorities. Areas in orange have a moderate conservation priority and areas in dark red have a high conservation priority.



Special thanks to the following data providers: City of Austin, Travis County, University of Texas at Austin, Texas Parks and Wildlife, Texas Historical Commission, CAPCOG, USGS

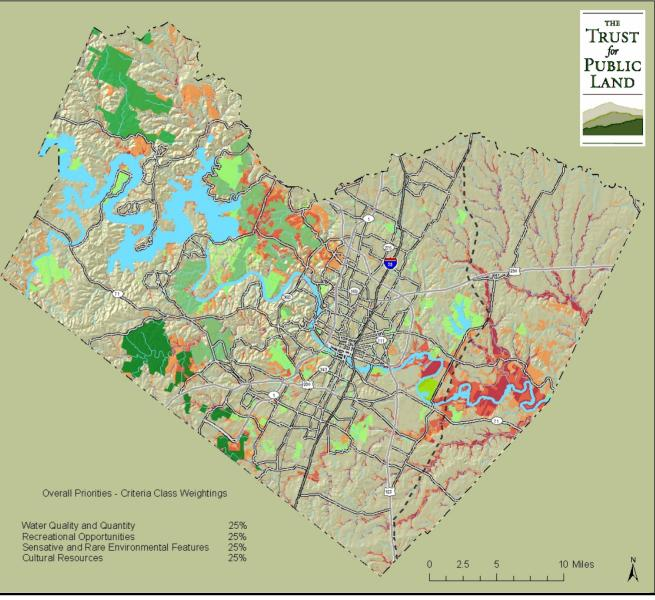
> Map created by Christian Smith for The Trust for Public Land on May 17, 2006

Created in ESRI ArcMap 9.1® Map Projection: NAD 1983 State Plane Texas Central FIPS 4203

TPL, The Trust for Public Land, and The Trust for Public Land logo are trademarks of The Trust for Public Land.
Copyright © 2006 The Trust for Public Land.

www.tbl.org

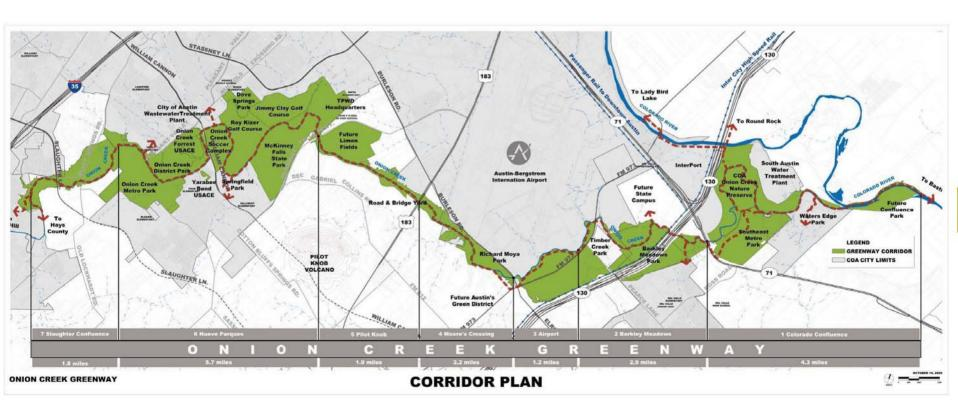
Information on this map is provided for purposes of discussion and visualization only.



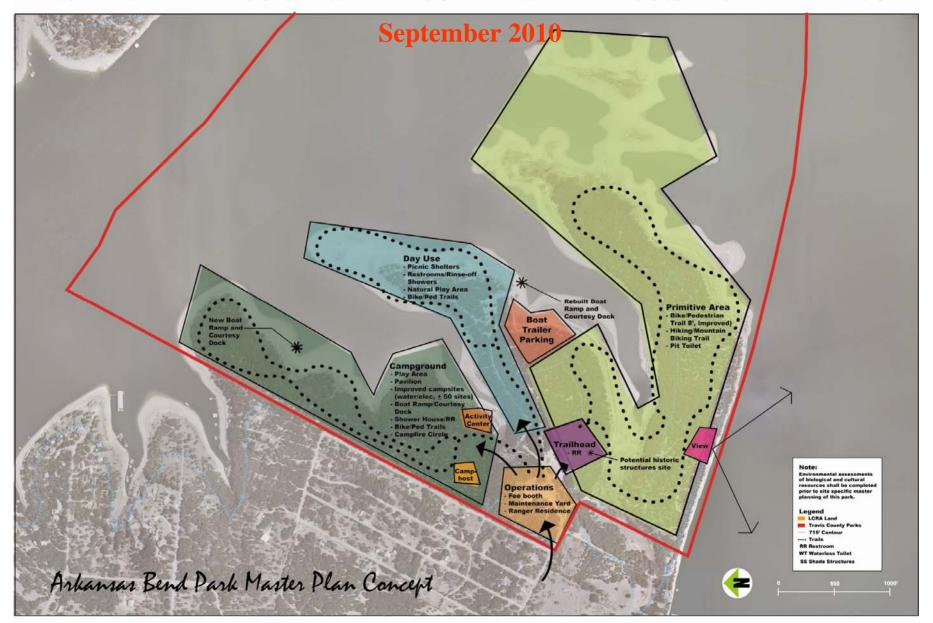
Concept Plan for the Onion Creek Greenway TRAVIS COUNTY NATURAL RESOURCES JONION CREEK GREENWAY

PRELIMINARY DRAFT

March 2010



Lake Travis Parks Master Plan



2011 Bond Objectives

- · Develop greenways, river corridors
- Improve Lake Travis access, park facilities
- Complete existing Metro Parks
- Reinvest in park infrastructure



Questions?

Wendy Scaperotta, MLA, AICP Senior Planner, TNR (512) 854-7655 wendy.scaperotta@co.travis.tx.us